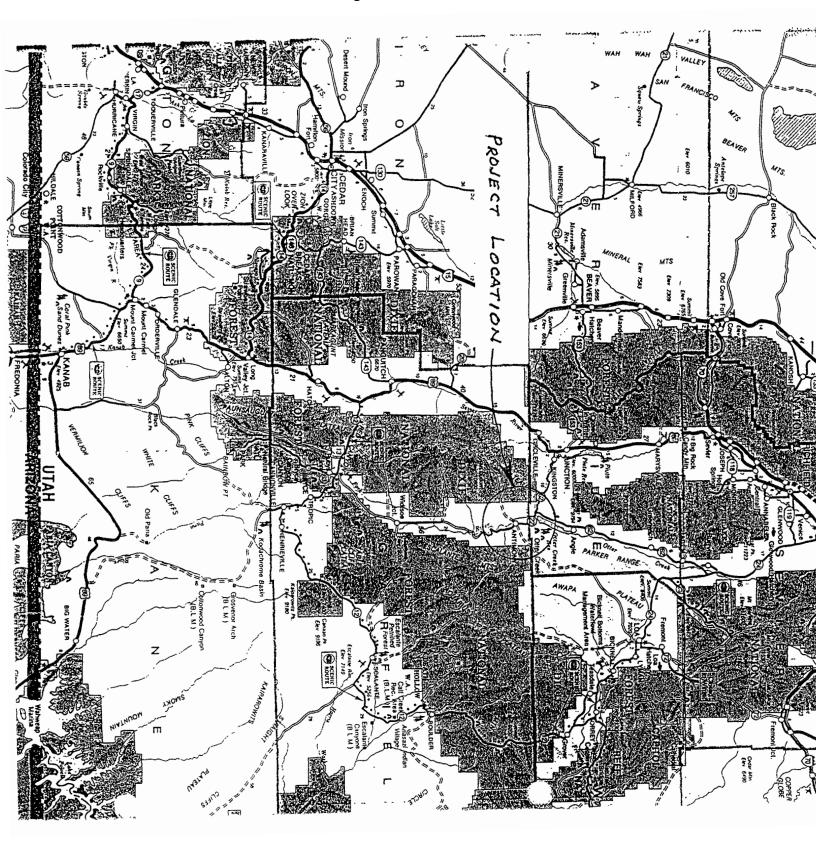
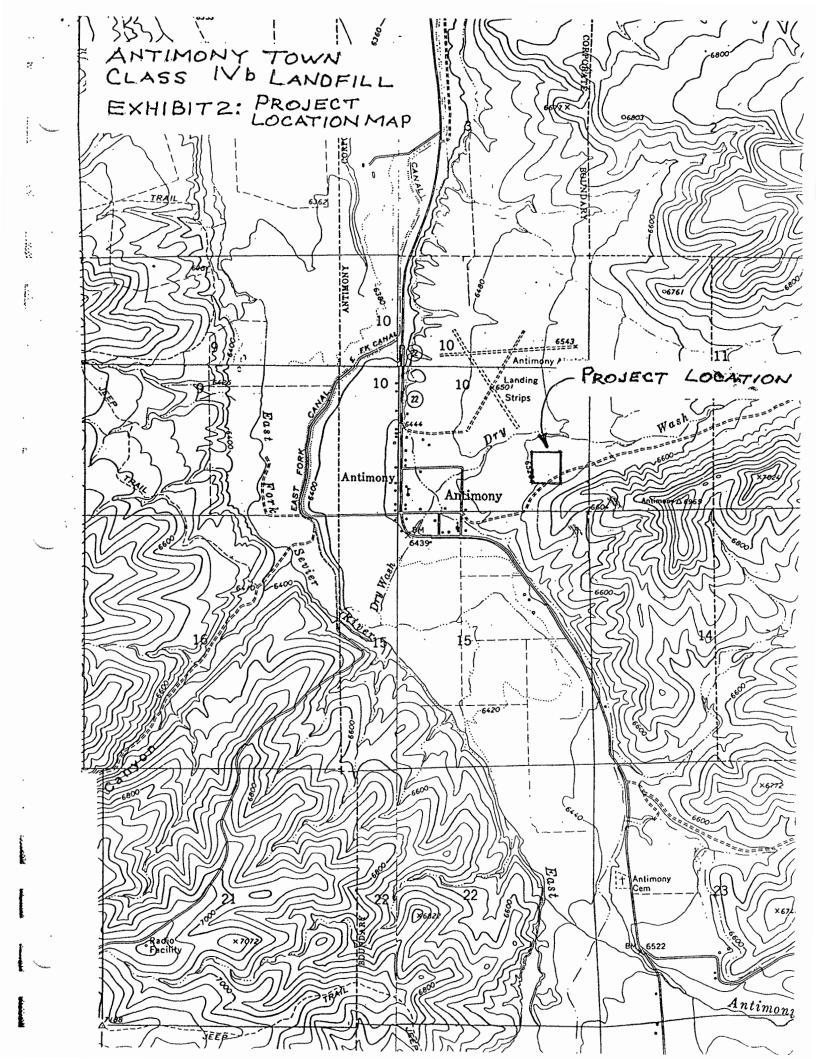
## Antimony Town Permit Attachment #1: Design and Location





Form 1860-9 (January 1988)

## The United States of America

To all to whom these presents shall come, Greeting:

Jtah 71137-03

WHEREAS,

A ( ) 19 1 445

Antimony Town, Utah

is entitled to a land patent pursuant to the Recreation and Public Purposes Act of June 14, 1926 (44 Stat. 741), as amended and supplemented (43 U.S.C. 869; et. seq.), for the following described land:

Salt Lake Meridian, Utah

T. 31 S., R. 2 W.,

sec. 10, NW 4 SE 4 SE 4.

containing 10.00 acres

NOW KNOW YE, that the UNITED STATES OF AMERICA, in consideration of the premises, and in conformity with said Act of Congress, HAS GIVEN AND GRANTED, and by these presents DOES GIVE AND GRANT unto the said Antimony Town, Utah, the land above described for use as a solid waste transfer station: TO HAVE AND TO HOLD the same, together with all rights, privileges, immunities, and appurtenances, of whatsoever nature, eunto belonging, unto the same Antimony Town, Utah, forever; and

## EXCEPTING AND RESERVING TO THE UNITED STATES:

- 1. A right-of-way thereon for ditches or canals constructed by the authority of the United States. Act of August 30, 1890 (43 U.S.C. 945).
- 2. All minerals, including oil and gas, with the right to prospect for, mine and remove the same. The Secretary of the Interior reserves the right to determine whether such mining and removal of minerals will interfere with the development, operation and maintenance of the transfer station.

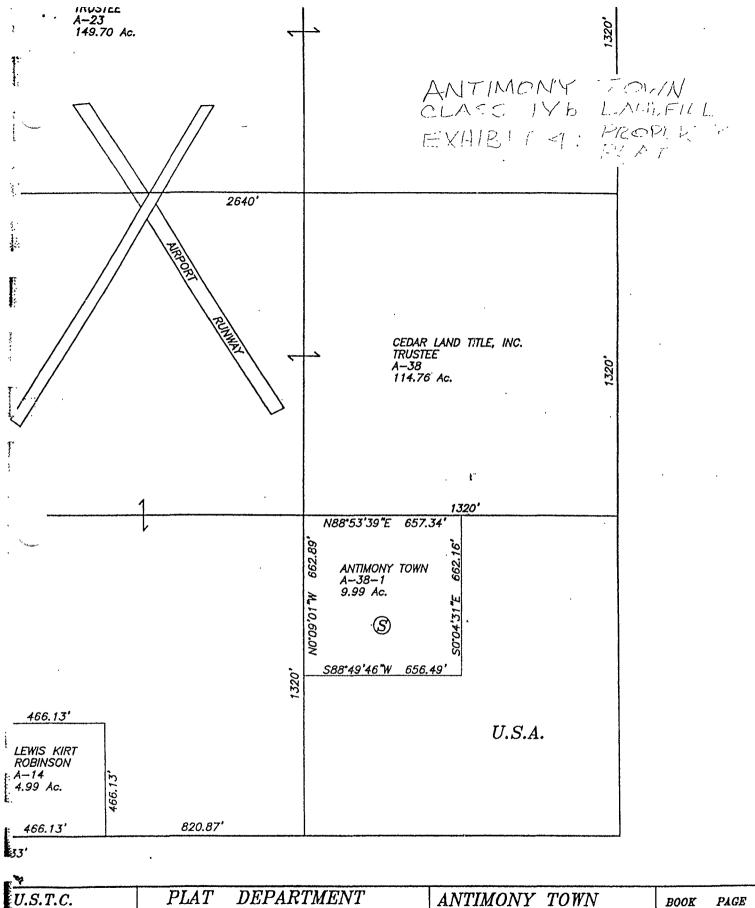
Antimony Town, Utah, its successors or assigns, assumes all liability for and shall defend, indemnify, and save harmless the United States and its officers, agents, representatives, and employees (hereinafter referred to in this clause as the United States), from all claims, loss, damage, actions, causes of action, expense, and liability (hereinafter referred to in this clause as claims) resulting from, brought for, or on account of, any personal injury, threat of personal injury, or property damage received or sustained by any person or persons (including the patentee's employees) or property growing out of, occurring, or attributable directly or indirectly, to the disposal of solid waste on, or the release of hazardous substances from T. 31 S., R. 2 W., SLM, sec. 10, NW % SE % SE %, regardless of whether such claims shall be attributable to: (1) the concurrent, contributory, or partial fault, failure, or negligence of the United States, or (2) the sole fault, failure, or negligence of the United

ANTIMONY TOWN CLASS IV6 LANDFILL

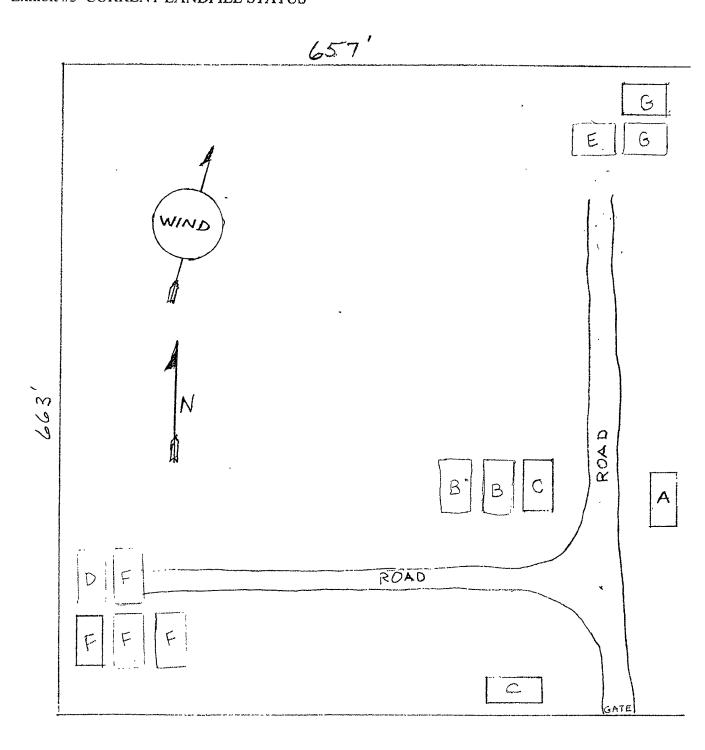
EXHIBIT 3: PROPERTY

43-95-0018

Ment Number\_



U.S.T.C. PROVAL	PLAT DEPARTMENT	ANTIMONY TOWN	BOOK PAGE
The royal	GARFIELD COUNTY, UTAH	SECTION 10 T.31S. R.02W.	A-3
	GARTIBLE COUNTY, UTAIT	DRAWN BY: L.B. DATE: 0-96	SCALE: 1"=400'



Scale: 1 in. = 100 ft.

A = Metal Storage (30' X 60') (200 sq. yds.)

B = Clean Green Yard Waste (10' X 50') (55 sq. yds.)

C = Previously Used Yard Waste (10' X 50') (55 sq. yds.)

D = Construction / Demolition Waste (10' X 50') (55 sq. yds.)

E = Dead Animal Pit (10' X 30') (33 sq. yds.)

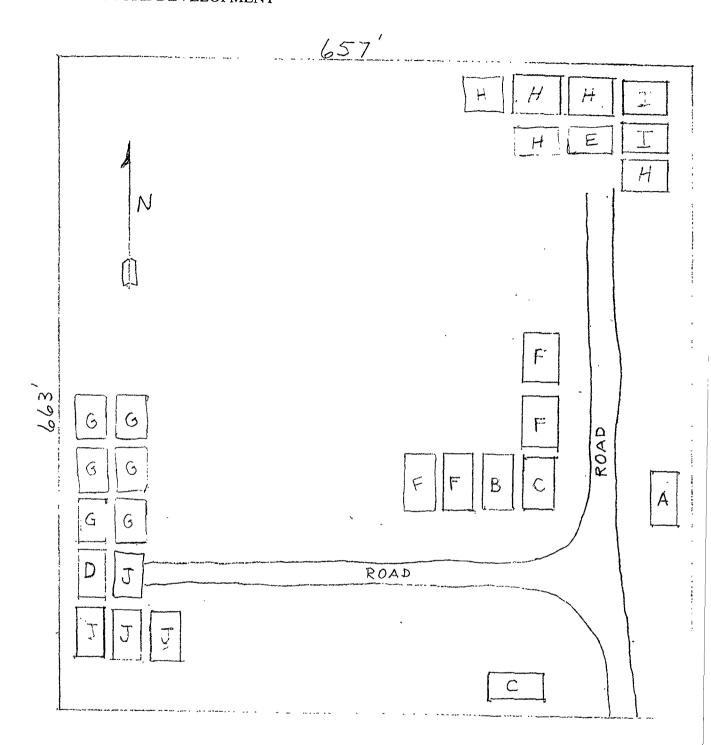
F = Previously Used Demolition Waste (10' X 50') (55 sq. yds.)

G = Previously Used Dead Animal Pit (10' X 30') (33 sq. yds.)

657 9 m ૭ ORY

ANTIMONY TOWY
CLASS IVE LANDFILL
TOPOGRAPHIC SKETCH

APPROX. SCALE: /'= 100'
DATE: JUNE 2001
DVMAN BY:
TORY TORKS



Scale: 1 in. = 100 ft.

A = Metal Storage (30' X 60') (200 sq. yds.)

B = Clean Green Yard Waste (10' X 50') (55 sq. yds.)

C = Previously Used Yard Waste (10' X 50') (55 sq. yds.)

D = Construction / Demolition Waste (10' X 50') (55 sq. yds.)

E = Dead Animal Pit (10' X 30') (33 sq. yds.)

F = Future Yard Waste Site (10' X 50') (55 sq. yds.)

G = Future Construction Waste Site (10'X 50') (55 sq. yds.)

H = Future Dead Animal Site (10' X 30') (33 sq. yds.)

I = Previously Used Dead Animal Pit

J = Previously Used Construction Demolition Pit